







- This drawing is the property of RPS Consulting Engineers, it is a confidential document and must not be copied, used, or its content divulged without prior written consent.

 All Levels refer to Ordnance Survey Datum, Malin Head.


 DO NOT SCALE, use figured dimensions only, if in doubt ask.

 Existing Services.

 Any information comerning the location of existing services indicated on this drawing is intended for general guidance only. It shall be the responsibility of the contractor to determine and verify the exact horscontal and vertical alignment of all cables, pipes, etc. (both underground and overhead) before work commences.
- Hard copies, dwf and pdf will form a controlled issue of the draw All other formats (dwg etc) are deemed to be an uncontrolled is and any work carried out based on these flies is at the recipient own risk. RPS will not accept any responsibility for any errors arising from the use of these flies, either by human error by the recipient, listing of the un-dimensioned measurements, compatibility with the recipients software, and any errors arising when these files are used to aid the recipients drawing production setting out on site.

awing. issue					
nts					
ne na					
ng ction,	D01	24.09.18	MC	DRAFT ISSUE	WC
	No.	Date	Ort.	Amendment / Issue	App

Drawn	JK	Project			
Checked	MC]		GREENWAY -	
Approved	I MC	SIR	JOHN ROGERSON'S	QUAY TO ORWELL	. PARK
Date	SEPT 2018	Title	PHOTOM	ONTAGE	
Scale	N/A @ A1		GRAND CAI	NAL LOCKS	
	N/A @ A3				
Job No.	MDT0761	File Ref.	MDT0761PD1002 - P	Drg. No. P1	Rev. D0





R:\MDT0761_Dodder Greenway\8.0 Drawings\MDT0761PD1002 - Public Display Photomontages.dwg

Údarás **Náisiúnta** lompai National **Transport** Authorit

(ii) DO NOT SCALE, use figured dimensions only.

General Notes

(i) Hard copies, dwf and pdf will form a controlled issue of the drawing. All other formats (dwg etc.) are deemed to be an uncontrolled issue and any work carried out based on these files is at the recipients own risk. RPS will not accept any responsibility for any errors from the use of these files, either by human error by the recipient, listing of the un-dimensioned measurements, compatibility with the recipients software, and any errors arising when these files are used to aid the recipients drawing production, or setting out on site.

(ii) This drawing is the property of RPS, it is a project confidential classified document. It must not be copied used or its contents divulged without prior written consent. The needs and expectations of client and RPS must be considered when working with this drawing. (iv) Information including topographical survey, geotechnic investigation and utility detail used in the design have been provided by others.

(iv)	contidential classified document. It must not be copied used or its contents divulged without prior written consent. The needs and expectations of client and RPS must be considered when working with this drawing. Information including topographical survey, geotechnical investigation and utility detail used in the design have						
	been provided by others.	D01	24.09.18	NA NC	DRAFT ISSUE	₩C	
(v)	All Levels refer to Ordnance Survey Datum, Malin Head.	No.	Date	Out.	Amendment / Issue	App	

RPS

T +353 1 4882900 F +353 1 2835676 W www.rpsgroup.com/ire E ireland@rpsgroup.com

DODDER GREENWAY -SIR JOHN ROGERSON'S QUAY TO ORWELL PARK Checked MC Approved MC Date SEPT 2018 Scale PHOTOMONTAGE

N/A @ A1 N/A @ A3 SOUTH DOCK ROAD

MDT0761 MDT0761PD1002 - P

D01







- This drawing is the property of RPS Consulting Engineers, it is a confidential document and must not be copied, used, or its content divulged without prior written consent.

 All Levels refer to Ordnance Survey Datum, Malin Head.

 DO NOT SCALE, use figured dimensions only, if in doubt ask.

 Existing Services.

 Any information comerning the location of existing services indicated on this drawing is intended for general guidance only. It shall be the responsibility of the contractor to determine and verify the exact horscontal and vertical alignment of all cables, pipes, etc. (both underground and overhead) before work commences.
- Hard copies, dwf and pdf will form a controlled issue of the drawing lother formats (dwg etc) are deemed to be an uncontrolled iss and any work carried out based on these files is at the recipients own risk. RPS will not accept any responsibility for any errors arising from the use of these files, either by human error by the recipient, listing of the un-dimensioned measurements, compatibility with the recipients software, and any errors arising when these files are used to aid the recipients drawing production setting out on site.

awing. issue					
nts					
ie					
ng ction,	D01	24.09.18	MIC	DRAFT ISSUE	'n
	No.	Date	OLC 14	Amendment / Issue	Арр

RPS

Drawn	JK	Project	
Checked	MC MC	DODDER GREENWAY -	
Approve	d MC	SIR JOHN ROGERSON'S QUAY TO ORWELL PARK	<
Date	SEPT 2018	Title PHOTOMONTAGE	
Scale	N/A @ A1	RIVERSIDE PATH ADJACENT TO	
	N/A @ A3	LANSDOWNE LAWN TENNIS CLUB	

MDT0761PD1002 - P

Job No. MDT0761

File Ref.

Drg. No. P3





R:MDT0761_Dodder Greenway\8.0 Drawings\WDT0761PD1002 - Public Display Photomontages.dwg



Údarás **Náisiúnta** lompair National **Transport** Authority

General Notes

(i) Hard copies, dwf and pdf will form a controlled issue of the drawing.
All other formats (dwg etc.) are deemed to be an uncontrolled issue and any work carried out based on these files is at the recipients own risk. RPS will not accept any responsibility for any errors from the use of these files, either by human error by the recipient, listing of the un-dimensioned measurements, compatibility with the recipients software, and any errors arising when these files are used to aid the recipients drawing production, or setting out on site.

(iii) This drawing is the confidential classification is confidential classification is confidential classification in continuation or incomparison. The needs must be considered must be considered.

(iii) This drawing is the property of RPS, it is a project confidential classified document. It must not be copied used or its contents divulged without prior written consent. The needs and expectations of client and RPS must be considered when working with this drawing.

investigation and u been provided by ot

	_				
Ordnance Survey Datum, Malin Head.	No.	Date	Out.	Amendment / Issue	App
others.	D01	24.09.18	NA PAC	DRAFT ISSUE	W _C
ing topographical survey, geotechnical utility detail used in the design have					
3					
ds and expectations of client and RPS d when working with this drawing.					
tents alvuigea without prior written					

RPS



Approved MC Date SEPT 2018 Scale N/A @ A1 N/A @ A3

Checked MC

MDT0761


DODDER GREENWAY -SIR JOHN ROGERSON'S QUAY TO ORWELL PARK

PHOTOMONTAGE LANSDOWNE RAILWAY UNDERPASS

D01 MDT0761PD1002 - P

(ii) DO NOT SCALE, use figured dimensions only.

(v) All Levels refer to O









This drawing is the property of RPS Consulting Engineers, it is a confidential document and must not be copied, used, or its content divulged without prior written consent.

All Levels refer to Ordnance Survey Datum, Malin Head.

DO NOT SCALE, use figured dimensions only, if in doubt ask.

Existing Services.


Any information comerning the location of existing services indicated on this drawing is intended for general guidance only. It shall be the responsibility of the contractor to determine and verify the exact horscontal and vertical alignment of all cables, pipes, etc. (both underground and overhead) before work commences.

Hard copies, dwf and pdf will form a controlled issue of the draw All other formats (dwg etc) are deemed to be an uncontrolled is and any work carried out based on these files is at the recipient own risk. RPS will not accept any responsibility for any errors arising from the use of these files, either by human error by the recipient, listing of the un-dimensioned measurements, compatibility with the recipients software, and any errors arising when these files are used to aid the recipients drawing production setting out on site.

rawing. d issue					
ents s			/		
the					
uction,	D01	24.09.18	MIC	DRAFT ISSUE	W
	No.	Date	Dr.	Amendment / Issue	Арр

T +353 1 4882900 F +353 1 2835676 W www.rpsgroup.com/ireland E ireland@rpsgroup.com

_						
	Drawn	JK	Project			
	Checked	MC			GREENWAY -	
	Approved	I MC	SIR	JOHN ROGERSON'S	QUAY TO ORWELL	PARK
	Date	SEPT 2018	Title	PHOTOM	ONTAGE	
	Scale	N/A @ A1		CLONSKEA	GH BRIDGE	
		N/A @ A3				
	Job No.	MDT0761	File Ref.	MDT0761PD1002 - P	Drg. No. P5	Rev. D01









- This drawing is the property of RPS Consulting Engineers, it is a confidential document and must not be copied, used, or its content divulged without prior written consent. All Levels refer to Ordance Survey Datum, Malin Head.

 10 DNT SCALE, use figured dimensions only, if in doubt ask.

 11 DNT SCALE, use figured dimensions only, if in doubt ask.

 12 Existing Services.

 Any information comerning the location of existing services indicated on this drawing is intended for general guidance only. It shall be the responsibility of the contractor to determine and verify the exact horsontal and vertical alignment of all cables, pipes, etc. (both underground and overhead) before work commences.
- Hard copies, dwf and pdf will form a controlled issue of the drawing form the formats (dwg etc) are deemed to be an uncontrolled issue and any work carried out based on these files is at the recipients own risk. RPS will not accept any responsibility for any errors arising from the use of these files, either by human error by the recipient, itsing of the un-dimensioned measurements, compatibility with the recipients software, and any errors arising when these files are used to aid the recipients drawing production setting out on site.

awing. issue					
nts					
ie					
ng ction,	D01	24.09.18	MIC	DRAFT ISSUE	WC
	No.	Date	OLL PA	Amendment / Issue	Арр

Drawn	JK	Project			
Checked	MC			GREENWAY -	
Approved	MC MC	SIR	JOHN ROGERSON'S	QUAY TO ORWELL	PARK
Date	SEPT 2018	Title	PHOTOM	ONTAGE	
Scale	N/A @ A1		DODDER VA	LLEY PARK	
	N/A @ A3				
Job No.	MDT0761	File Ref.	MDT0761PD1002 - P	Drg. No. P6	Rev. D01







This drawing is the property of RPS Consulting Engineers, it is a confidential document and must not be copied, used, or its content divulged without prior written consent.

All Levels refer to Ordnance Survey Datum, Malin Head.

DO NOT SCALE, use figured dimensions only, if in doubt ask.

Existing Services.


Any information concerning the location of existing services. Indicated on this drawing is intended for general guidance only. It shall be the responsibility of the contractor to determine and verify the exact horizontal and vertical alignment of all cables, pipes, etc. (both underground and overhead) before work commences.

Hard copies, dwf and pdf will form a controlled issue of the draw All other formats (dwg etc) are deemed to be an uncontrolled is and any work carried out based on these flies is at the recipient own risk. RPS will not accept any responsibility for any errors arising from the use of these flies, either by human error by the recipient, tising of the un-dimensioned measurements, compatibility with the recipients software, and any errors arising when these flies are used to aid the recipients drawing production setting out on site.

rawing. d issue					
ents s					
the					
	D01	24.09.18	MIC	DRAFT ISSUE	W
	No.	Date	Di.	Amendment / Issue	Арр

T +353 1 4882900 F +353 1 2835676 W www.rpsgroup.com/ireland E ireland@rpsgroup.com

Control	Standard Standard					
	Drawn	JK	Project			
	Checked	MC			GREENWAY -	
	Approved	d MC	SIR	JOHN ROGERSON'S	QUAY TO ORWELL	. PARK
	Date	SEPT 2018	Title	PHOTOM	ONTAGE	
	Scale	N/A @ A1		DODDER VA	ALLEY PARK	
		N/A @ A3				
	Job No.	MDT0761	File Ref.	MDT0761PD1002 - P	Drg. No. P7	Rev. D01









- This drawing is the property of RPS Consulting Engineers, it is a confidential document and must not be copied, used, or its content divulged without prior written consent.

 All Levels refer to Ordnance Survey Datum, Malin Head.

 DO NOT SCALE, use figured dimensions only, if in doubt ask.

 Existing Services.

 Any information comerning the location of existing services indicated on this drawing is intended for general guidance only. It shall be the responsibility of the contractor to determine and verify the exact horscontal and vertical alignment of all cables, pipes, etc. (both underground and overhead) before work commences.
- Hard copies, dwf and pdf will form a controlled issue of the draw All other formats (dwg etc) are deemed to be an uncontrolled is and any work carried out based on these flies is at the recipient own risk. RPS will not accept any responsibility for any errors arising from the use of these flies, either by human error by the recipient, listing of the un-dimensioned measurements, compatibility with the recipients software, and any errors arising when these flies are used to aid the recipients drawing production setting out on site.

Irawing. d issue ients s the					
uction,	D01	24.09.18	MIC	DRAFT ISSUE	- N
	No.	Date	OLC 14	Amendment / Issue	Ap

Drawn	JK	Project				
Checked	MC	DODDER GREENWAY -				
Approved	MC	SIR	QUAY TO ORWELL	LL PARK		
Date	SEPT 2018	Title	PHOTOM	ONTAGE		
Scale	N/A @ A1	DARTRY PARK WEST				
	N/A @ A3					
Job No.	MDT0761	File Ref.	MDT0761PD1002 - P	Drg. No. P8	Rev. D01	







- enterial notices

 This drawing is the property of RPS Consulting Engineers, it is a confidential document and must not be copied, used, or its content divulged without prior written consent.

 All Levels refer to Ordinance Survey Datum, Malin Head.

 DNOT SCALE, use figured dimensions only, if in doubt ask.

 Existing Services.

 Any information concerning the location of existing services indicated on this drawing is intended for general guidance only. It shall be the responsibility of the contractor to determine and verify the exact hortoxallal and vertical alignment of all cables, pipes, etc. (both underground and overhead) before work commences.
- Hard copies, dwf and pdf will form a controlled issue of the c All other formats (dwg etc) are deemed to be an uncontrolle and any work carried out based on these files is at the recipi wom risk. RPS will not accept any responsibility for any error arising from the use of these files, either by human error by recipient, listing of the un-dimensioned measurements, compatibility with the recipients software, and any errors aris when these files are used to aid the recipients drawing prod or setting out on site.

e drawing. lled issue					
rors					
by the arising					
oduction,	D01	24.09.18	MIC	DRAFT ISSUE	WC
	No.	Date	OLC.	Amendment / Issue	Арр

West Pier
Business Campus
Dun Laoghaire
Co Dublin

T +353 1 4882900
F +353 1 2836576
www.rpsgroup.com/ireland
ireland@rpsgroup.com

Drawn	JK	Project				
Checked	MC]	DODDER GREENWAY -			
Approved	I MC	SIR JOHN ROGERSON'S QUAY TO ORWELL PARK				
Date	SEPT 2018	Title	PHOTOM	IONTAGE		
Scale	N/A @ A1		DODDER ROAD LOWER			
	N/A @ A3					
Job No.	MDT0761	File Ref.	MDT0761PD1002 - P	Drg. No. P9	Rev. D01	