

### GENERAL NOTES

DO NOT SCALE FROM DRAWINGS. WORK TO FIGURED DIMENSIONS ONLY. ARCHITECT TO BE NOTIFIED OF ANY DISCREPANCIES.

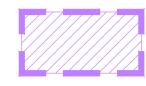
ONLY. ARCHITECT TO BE NOTIFIED OF ANY DISCREPANCIES.

THIS DRAWING TO BE READ IN CONJUNCTION WITH ALL
ARCHITECT'S DRAWINGS, SPECIFICATIONS CONSULTANT'S
DESIGN TEAM DRAWINGS AND SPECIFICATIONS.

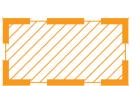


## LEGEND

SITE BOUNDARY OF PLANNING APPLICATION



AREA PROPOSED TO BE TAKEN IN CHARGE BY LOCAL AUTHORITY




AREA PROPOSED TO BE MANAGED

AREA PROPOSED TO BE MANAG BY PPP CO.

#### REPRODUCED UNDER:

Licence No. CYAL50382541



## FOR PLANNING

CLIENT:
NDFA on behalf of Dublin City Council

PROJECT TITLE
PPP SHB 4 & 5- BALLYMUN

# PROPOSED TAKING IN CHARGE PLAN

 DRN BY:
 CHK BY:
 SCALE:
 DATE:
 REVISION:
 JOB NO:

 PMcN | PMcN | 1:500 @ A1 | 27/05/24 | 1 | 23004

 DRAWING NUMBER:
 STATUS CODE:

 SHB5-BMD-DR-MCORM-AR-P3-1011
 P3



No.1 Grantham Street, Dublin 8 D08 A49Y Tel: +353 (01) 478 8700 Block 6, Central Business Park Tullamore, County Offaly, R35 F6F8 Tel: +353 (057) 932 3867

Figured dimensions only to be used. This drawing is copyright of MCORM Ltd. All information is shared as per approved use in accordance with I.S NA:2021 to I.S. EN ISO 19650-2: 2018. If 'Status Code' above is empty, this information has been shared as Status Code S0 - Work in Progress (WIP) / Draft.